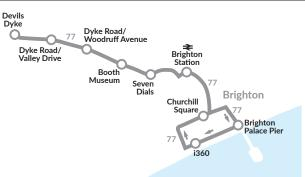
### Palace Pier • City Centre • Dyke Road • Devil's Dyke



to Devil's Dyke

## Brighton Hove Buses

City Council Route 77 is partly funded by Brighton & Hove City Council




Route 77 is partly funded by Brighton & Hove City Council and the National Trust. Together with South Downs National Park Authority they form the 'Breeze up to the Downs' Partnership whose mission is to improve access by bus to popular downland destinations. For questions and comments please call 01273 292480.

Special £5 return, which you also can use to return on any 77, 78 or 79 bus if you have walked between any of Breeze up to the Downs destinations. City SAVER tickets only valid as far as Dyke Road/Tongdean Lane.

#### Saturdays, Sundays and Public Holidays from 4 October 2020

route number	77	77	77	77	77	77	77	77
Brighton Palace Pier (stop N)	0900	1015	1130	1245	1400	1515	1630	1745
British Airways i360	0903	1018	1133	1248	1403	1518	1634	1748
Churchill Square (stop F)	0907	1023	1138	1253	1409	1524	1639	1754
Brighton Station	0911	1027	1144	1259	1415	1530	1645	1800
Seven Dials, Dyke Road	0914	1030	1147	1302	1418	1533	1648	1803
Dyke Road, Woodruff Avenue	0919	1036	1153	1308	1424	1539	1654	1808
Dyke Road Avenue, Tongdean Lane	0921	1038	1155	1310	1426	1541	1656	1810
Devil's Dyke Hotel	0930	1047	1203	1319	1435	1550	1705	1818
route number	77	77	77	77	77	77	77	77
Devil's Dyke Hotel	0938	1052	1207	1322	1437	1552	1707	1822
Dyke Road Avenue, Tongdean Lane	0946	1101	1216	1331	1446	1601	1715	1830
Dyke Road Avenue, Tongdean Lane Dyke Road, Woodruff Avenue	0946 0948	1101 1103	1216 1218	1331 1333	1446 1448	1601 1603		
							1715	1830
Dyke Road, Woodruff Avenue	0948	1103	1218	1333	1448	1603	1715 1717	1830 1832
Dyke Road, Woodruff Avenue Seven Dials, Buckingham Place	0948 0955	1103 1111	1218 1226	1333 1341	1448 1455	1603 1610	1715 1717 1724	1830 1832 1838
Dyke Road, Woodruff Avenue Seven Dials, Buckingham Place Brighton Station	0948 0955 0958	1103 1111 1115	1218 1226 1231	1333 1341 1346	1448 1455 1459	1603 1610 1614	1715 1717 1724 1728	1830 1832 1838 1842





The Devil's Dyke is a deep valley in the Downs to the west of Saddlescombe and five miles north-west of Brighton in the parish of Poynings. The adjacent hill has no particular name of its own, but is crowned by an Iron Age hill fort and, at 711 feet above sea-level, has magnificent views over the Weald. The legend of the Dyke is widely known it is said that the Devil dug the chasm to allow the sea to inundate the churches and pious inhabitants of the Weald, but an old lady, on hearing the noise, lit a candle and Ol' Nick, believing it to be the rising sun, left his terrible work unfinished. In reality the 300-foot-deep valley was carved by tremendous amounts of water running off the Downs during the last Ice Age when large amounts of snow thawed and the frozen chalk prevented any further absorption; erosion was aided by the freeze-thaw cycle and the valley was deepened by the 'sludging' of the saturated chalk.

### City Centre • Lewes Road • Stanmer Park





78

# Brighton Hove Buses



Route 77 is partly funded by Brighton & Hove City Council and the National Trust. Together with South Downs National Park Authority they form the 'Breeze up to the Downs' Partnership whose mission is to improve access by bus to popular downland destinations. For questions and comments please call 01273 292480.

Special £5 return, which you also can use to return on any 77, 78 or 79 bus if you have walked between any of Breeze up to the Downs destinations. City SAVER tickets only valid as far as Dyke Road/Tongdean Lane.

### Saturdays, Sundays and Public Holidays only

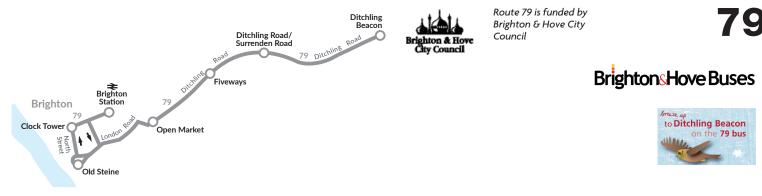
route number	78	78	78	78	78	78	78
Old Steine (stop U)	1000	1100	1200	1310	1420	1530	1640
Brighton Station 🔫 (stop D)	1006	1106	1207	1317	1427	1537	1647
Open Market, Oxford Street	1013	1113	1214	1324	1434	1544	1654
Lewes Road, opp Bus Garage	1019	1119	1220	1330	1440	1550	1700
Brighton University, Avenue 🔫	1021	1121	1222	1332	1442	1552	1702
Lewes Road, Coldean Lane	1024	1124	1225	1335	1445	1555	1705
Stanmer Park Gates	1027	1127	1228	1338	1448	1558	1708
Stanmer Village Church	1030	1130	1231	1341	1451	1601	1711
Ū.							

route number	78	78	78	78	78	78	78
Stanmer Village Church	1033	1133	1235	1345	1455	1605	1715
Stanmer Park Gates	1036	1136	1238	1348	1458	1608	1718
Lewes Road, Coldean Lane	1039	1139	1241	1351	1501	1611	1721
Brighton University, Avenue 🔫	1042	1142	1244	1354	1504	1614	1724
Lewes Road, Bus Garage	1045	1145	1247	1357	1507	1617	1727
London Road, Shops	1052	1152	1254	1404	1514	1624	1734
Old Steine (stop U)	1058	1158	1300	1410	1520	1630	1740
Brighton Station 🔫 (stop D)	1106	1207	1317	1427	1537	1647	



### City Centre • Ditchling Road • Ditchling Beacon

ROUTE



Route 77 is partly funded by Brighton & Hove City Council and the National Trust. Together with South Downs National Park Authority they form the 'Breeze up to the Downs' Partnership whose mission is to improve access by bus to popular downland destinations. For questions and comments please call 01273 292480.

Special £5 return, which you also can use to return on any 77, 78 or 79 bus if you have walked between any of Breeze up to the Downs destinations. City SAVER tickets only valid as far as Dyke Road/Tongdean Lane.

## Saturdays, Sundays and Public Holidays only

79	79	79	79	79	79	79
0945	1045	1145	1255	1405	1515	1625
0951	1051	1152	1302	1412	1522	1632
0958	1058	1159	1309	1419	1529	1639
1003	1103	1204	1314	1424	1534	1644
1005	1105	1206	1316	1426	1536	1646
1009	1109	1210	1320	1430	1540	1650
1013	1113	1215	1325	1435	1545	1655
	0945 0951 0958 1003 1005 1009	0945 1045 0951 1051 0958 1058 1003 1103 1005 1105 1009 1109	0945 1045 1145 0951 1051 1152 0958 1058 1159 1003 1103 1204 1005 1105 1206 1009 1109 1210	0945 1045 1145 1255   0951 1051 1152 1302   0958 1058 1159 1309   1003 1103 1204 1314   1005 1105 1206 1316   1009 1109 1210 1320	0945 1045 1145 1255 1405   0951 1051 1152 1302 1412   0958 1058 1159 1309 1419   1003 1103 1204 1314 1424   1005 1105 1206 1316 1426   1009 1109 1210 1320 1430	0945 1045 1145 1255 1405 1515   0951 1051 1152 1302 1412 1522   0958 1058 1159 1309 1419 1529   1003 1103 1204 1314 1424 1534   1005 1105 1206 1316 1426 1536   1009 1109 1210 1320 1430 1540

route number	79	79	79	79	79	79	79
Ditchling Beacon Car Park	1015	1115	1220	1330	1440	1550	1700
Ditchling Road, Upper Lodges	1019	1119	1224	1334	1444	1554	1704
Ditchling Road, Surrenden Road	1023	1123	1228	1338	1448	1558	1708
Fiveways, Ditchling Road	1026	1127	1232	1342	1452	1602	1712
London Road, Shops	1032	1134	1239	1349	1459	1609	1719
Old Steine (stop U)	1037	1140	1245	1355	1505	1615	1725
Brighton Station	1051	1152	1302	1412	1522	1632	

**Bus Times**